

Marine Electronics, Electrical & Satellite Communications www.mackaymarine.com

2020 Fish Flyer

FURUNO



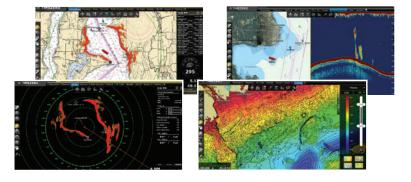
The FURUNO FAR22x8 series is a brand-new radar series characterized by its state-of-the-art antenna design and innovative signal processing techniques.

FURUNO latest and finest technologies and intuitive design will increase situational awareness and enable safer than ever navigation.

FAR2218BB/30M CBL/6.5 FT. Array \$20,490 FAR2228BB/30M CBL/6.5 FT. Array \$24,490

<section-header>

PROFESSIONAL



TZ Professional software has been designed to answer the navigation needs and requirements of all professional seafarers. With features that are truly cutting-edge, TIMEZERO software has two main objectives: Supreme Control & Performance. Discover how TIMEZERO software caters to your needs no matter your activity.

Available with local Rookeries data!

Pricing depends on software package


ballard@mackaymarine.com +1 206 282 8080 dutchharbor@mackaymarine.com +1 907 581 1679 tacoma@mackaymarine.com +1 253 922 6260

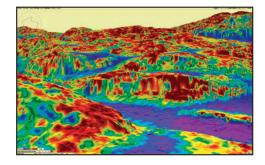




The Best Seafloor Mapping and Fishing Tool Available

- Available with Optional Bottom Hardness and Now Weather
- Featuring Multi-Beam Capability



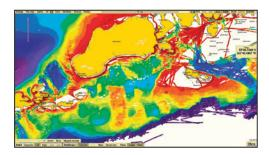


Ask Us About Our System Pricing Based On Your Requirements. End of Year Specials!


Upgrade to the NEW M4 Olex Computer



- Using the Official Olex M Series
 Fan-Less Computer, with
 Solid-State Hard Drive
- No Moving Parts
- 12/24 Volt Operation



The Most Comprehensive Seafloor Data Sharing Program Available





Add Bottom Hardness

- Code-HT Seafloor Bottom Hardness
- Software Key
- \$2,100

Olex AIS Fishing System

Olex AIS Software Key \$525

Multibeam Technologies

Olex ATEC 200 & 400 Sea Floor Mapping Systems Map the Seafloor Bottom with Ease

- Unmatched Bottom Profiling for Locating Edges and Protecting Gear
- Detailed Bottom Coloring for
 Ease of Locating Shoals and Holes
- Most Detailed Seafloor Data Available
- Industry-leading Bottom Hardness Detection

Olex GRIB Weather KEY

Optional Weather Forecast System with Automatic GRIB File Download. **\$525**



 Compatible with Koden FX or Simrad ES

Olex ITI Trawl Key \$1,000







The stands

2020 Fall Fish Flyer











- Morepowerful Quad-core Processor for Lightning-fast Response

- Built-in Dual Channel 1 kW TruEcho CHIRP™ & CW Fish Finder

- Large 19" and 16" Multi-touch IPS Display for Maximum Brightness

- Hybrid 12" Display with RotoKey™ and Buttons for Added Accessibility

Pricing depends on software package

NEW! High-Brite Technology Monitors From Mackay

Finally a high NIT industrial monitor at a low cost! All monitors come with HDMI, DVI, VGA, and composite inputs, dimmer and dimmer control knob. 10-40 VDC. Available in 15" and 19" 4:3 and 21.5: widescreen. Great for flush mounting.



21.5" available late 2020



FA170 AIS – Class A AIS Transponder – 4.3" Color LCD \$3,995



GMDSS/RC1815DF Furuno is Go for IMO, they hit all of the regulations that your vessel requires. **\$31,875**



Sailor 6333D A3 GMDSS Console Safety & IMO Regulation-At-Sea, Dual Inmarsat-C configuration will satisfy your GMDSS A3 area requirements. \$36,685



CONFIDENCE TO GO WHEREVER THE JOB TAKES YOU

THE SIMRAD AUTOPILOT LEGACY CONTINUES.



🛞 NEW 🔺 AP70 MK2



NEW A2004

The legacy continues with a new addition to the family. With a customisable Work Mode, low/high speed modes, and thruster integration, the Simrad AP70 MK2 is equally at home on board a work boat, commercial fishing vessel, or passenger vessel. Auto steering has never been so easy with the AP70 MK2 delivering reliable auto-steering performance tuned specifically to match a vessel's control characteristics. It's what we do!



www.navico.com/commercial







ECHOMAP™ UHD 64cv Chartplotter/Sonar – 6″ Color Display

- U.S. LakeVü g3 Maps &
- BlueChart[®] g3 Charts
- Transducer Extra

\$499.99



AIS[™] 800 Blackbox Transceiver

- 5W Class B AIS
 Built-in GPS
 NMEA 2000[®]
- Internal VHF Splitter

\$999.99



xHD Radar Domes

- 18" or 24" 4kW 48NM
 GMR™ 18 xHD \$1,599.99
 GMR™ 24 xHD \$2,399.99



GPSMAP[®] 1042xsv & 1242xsv Chartplotter/Sonar

- 10" or 12" Color Display
- GT52-TM Transducer
- U.S. LakeVü g3 Maps & BlueChart[®] g3 Charts
- GPS and GLONASS Receiver
- Optional Radar
- 1042xsv \$1,499.99
- 1242xsv \$2,199.99



inReach Explorer®+

- Satellite Communicator with Maps and Sensors
- Two-way Text Messaging Via Global Iridium[®] Satellite Network
- Satellite Subscription Required
- \$449.99



STANDARD HORIZON

GX2000 VHF

- AlS Input
- Submersible JIS-7/IPX7
- User Programmable
- Soft Keys **\$383.99**



o ICOM[®]

IC-M506 VHF Radio/ AIS Combo

- Last Call Voice Recording
 Active Noise Cancelling
- 25W Two-way Hailer

\$755



STANDARD HORIZON

GX2400 VHF/AIS

- AIS/AIS SART Target Display
- Built-in GPS
- Second Station Capability
 \$749.99





P4 Color Autopilot Pack

Magnetic Compass SensorRotary Feedback

System pricing depends on components






TECHNOLOGY FOR SUSTAINABLE FISHERIES

Simrad FX80 – State-of-the-Art Live Video Catch Monitoring System

Unique System Enables Watching & Managing Your Catch Dynamically to Avoid By-Catch

- Real-Time Video Feed Inside the Trawl
- Proven Underwater Camera & High-Intensity LED
- Video Record, Edit, Export & Playback
- Power & Data Connection to Optional Subsea Equipment:
 - Color HD IP Camera(s)
 - Active Net Sorting Devices
 - Scientific Instruments
- Optional Integration with Simrad DFS75 Trawl Sonar
 - Provides High-Res Sonar & Echo Sounder Images
- Up to Three Displays; Requires 11mm Equiv. 3rd Wire Cable



Improve the Visibility of Your Trawn and Seine, Maximize Efficiency, Save on Fuel, and Reduce Gear Damage!



Satellite Communications

THALES

Thales VesseLINK

- Iridium Certus 700 Services
- 325 Up/704 Down
- Light-weight Antenna
- 100% Global Coverage
- Excellent Backup for VSAT

Pricing varies




CLS

141

Vessel Monitoring

Triton VMS

- 100% Global Iridium Coverage
- Real-time Reporting
- Geo-fencing
- Email Capable
- \$2900





ECC Globe

with 99.9% Reliability - Compact, Robust,

and Easy to Install

at \$225

New Unlimited Airtime Plans from inmarsat

- High Resolution Vector Bathymetric Maps
- Navigation Charts
- Rookeries Data Available **Pricing varies**



ה / ו / ו

Barksdale[®]

Dialight

GLAMOX

CONTROL PRODUCTS

Mackay Marine Electrical Services

Marine Electricians

Electrical Supply Stores – with \$200k+ Inventory, in Ballard & Dutch Harbor

Alarm Panels • Watch Alarms • Battery Chargers • Lighting: Navigation, Deck & Sodium • Motors • Motor Starters Pumps • Generators • Load Sharing • Shore Power • Complete AC & DC Systems • **Regulators** • Converters • Inverters



by Schneider Electric





Serving You Across America and Around the Globe

ballard@mackaymarine.com dutchharbor@mackaymarine.com +1 206 282 8080

+1 907 581 1679

tacoma@mackaymarine.com +1 253 922 6260

Act Now! Contact your Local Mackay Office for Year-End Pricing Specials.



